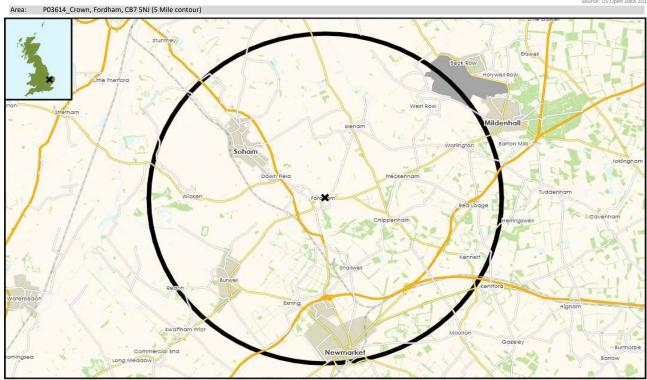


MAP OF AREA

© 2023 CACI Limited and all other applicable third party notices can be found at www.caci.co.uk/copyrightnotices.pdf
Source: OS Open Data 2018



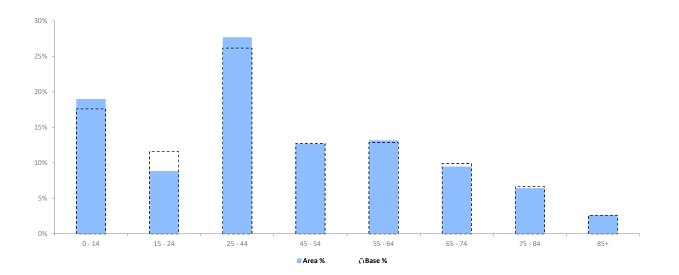


POPULATION PROJECTIONS

© 2023 CACI Limited and all other applicable third party notices (Population Estimates and Projections) can be found at www.caci.co.uk/copyrightnotices.pdf

Area: P03614_Crown, Fordham, CB7 5NJ (5 Mile contour)
Base: Great Britain
Year: 2022

	Area Profile	Area %	Base %	Index av=100	0	100	200
0 - 14	10,240	19.0	17.6	108			
15 - 24	4,766	8.8	11.6	76			
25 - 44	14,938	27.7	26.2	106			
45 - 54	6,843	12.7	12.7	100			
55 - 64	7,100	13.2	12.8	103		T I	
65 - 74	5,102	9.5	9.9	96		i (
75 - 84	3,473	6.4	6.7	97		- Î	
85+	1,449	2.7	2.6	105		i i	
Total population	53,911						





EXPENDITURE

© 2023 CACI Limited and all other applicable third party notices (COICOP Expenditure) can be found at www.caci.co.uk/copyrightnotices.pdf

Area: P03614_Crown, Fordham, CB7 5NJ (5 Mile contour)

Base: Great Britain Year: 2022

EXPENDITURE ESTIMATES PER WEEK

	Area Spend	Area spend per hhs	Base spend per hhs	Index av=100	0 100	200
COICOP Categories						
1. Food & non-alcoholic beverages	£1,699,892	£72.74	£73.74	99		
2. Alcoholic beverages, tobacco and narcotics	£633,059	£27.09	£27.43	99		
3. Clothing & Footwear	£954,897	£40.86	£41.92	97	1	
4. Housing, water, electricity, gas and other fuels	£1,886,706	£80.73	£92.23	88		
5. Furnishings, equipment and routine maintenance	£888,572	£38.02	£39.49	96	1	
6. Health	£390,523	£16.71	£16.97	98		
7. Transport	£2,983,275	£127.65	£115.30	111		
8. Communication	£337,509	£14.44	£14.64	99		
9. Recreation & Culture	£2,200,931	£94.18	£100.48	94		
10. Education	£486,192	£20.80	£22.34	93		
11. Restaurants & Hotels	£1,859,516	£79.57	£82.30	97	1	
12. Miscellaneous goods and services	£2,550,181	£109.12	£104.94	104	1	
Total Expenditure	£16,871,253	£721.92	£731.77	99	1	

Expenditure calculated for RF Centres includes weighted residential, worker and tourist spend; for RF catchments it includes weighted residential spend only. For all other catchments it includes residential, online and domestic tourist spend (all spend originating from these areas).

The figures are calculated from data from the Living Costs and Family (LCF) survey conducted by the Office for National Statistics. The analyses in this report are carried out by CACI and those who carried out the original collection and analysis of the data bear no responsibility for their further analysis or interpretation. The spend figures are based on current prices for the year stated at the top of the report. The Classification of Individual Consumption by Purpose (COICOP) is published by the UN Statistics Division to provide an international standard for the reporting of expenditure. Totals are controlled to national figures supplied by ONS Consumer Trends.





UP TO DATE DEMOGRAPHICS

© 2023 CACI Limited and all other applicable third party notices (Up to Date Demographics) can be found at www.caci.co.uk/copyrightnotices.pdf

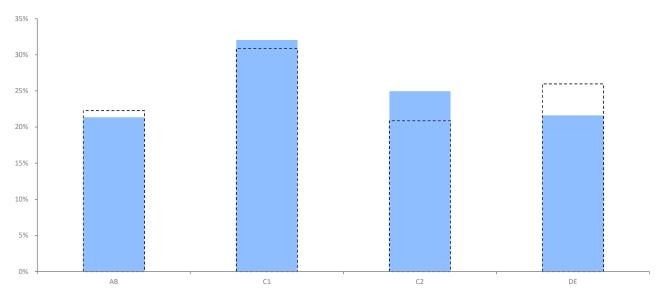
rea: P03614_Crown, Fordham, CB7 5NJ (5 Mile contour)

Base: Great Britain Year: 2022

SOCIAL GRADE

Area Profile	Area %	Base %	Index av=100	0	100	200
4,930	21.4	22.3	96		1	
7,402	32.1	30.9	104		1	
5,762	25.0	20.9	120			
4,992	21.6	26.0	83			
	4,930 7,402 5,762	4,930 21.4 7,402 32.1 5,762 25.0	4,930 21.4 22.3 7,402 32.1 30.9 5,762 25.0 20.9	Area Profile Area % Base % av=100 4,930 21.4 22.3 96 7,402 32.1 30.9 104 5,762 25.0 20.9 120	Area Profile Area % Base % av=100 4,930 21.4 22.3 96 7,402 32.1 30.9 104 5,762 25.0 20.9 120	Area Profile Area % Base % av=100 0 100 4,930 21.4 22.3 96 7,402 32.1 30.9 104 5,762 25.0 20.9 120

/on state benefit,unemployed, lowest grade workers
Total household reference persons aged 16 to 64 23,086



■Area % □Base %



CGA LICENCED PREMISES

© 2023 CACI Limited and all other applicable third party notices (CGA) can be found at www.caci.co.uk/copyrightnotices.pdf

Area: Base: P03614_Crown, Fordham, CB7 5NJ (5 Mile c Great Britain 2022

Year:

Licence Type	Profile	Per 1000 Pop (Area)	Per 1000 Pop (Base)	Index	0	100 200
Pubs & Full On	47	87.2	82.8	105		1
Proprietary Club	4	7.4	7.5	99		Ī
Registered Club	19	35.2	28.7	123		
Restaurant	14	26.0	32.5	80		
Residential	2	3.7	2.8	134		

Name	Description	License Type	Owner Name	Postcode
Dykes End	Independent Free	Pubs & Full On	Independent Free	CB25 OJD
Burwell House Res Centre	Independent Free	Residential	Independent Free	CB25 0D
Fox Inn	Independent Free	Pubs & Full On	Independent Free	CB25 0D
Burwell Community Sports Centre	Independent Free	Proprietary Club	Independent Free	CB25 0D1
Five Bells	Greene King	Pubs & Full On	Greene King	CB25 0HI
Brook Entertainment	•	Pubs & Full On	•	CB 7 5AD
	Independent Free		Independent Free	
Carpenters Arms	Independent Free	Pubs & Full On	Independent Free	CB 7 5AE
Cherry Tree	Greene King	Pubs & Full On	Greene King	CB 7 5AH
ountain	Stonegate Pub Company	Pubs & Full On	Stonegate Pub Company	CB 7 5DS
Soham Town Rangers Football Club	Independent Free	Registered Club	Independent Free	CB 7 5EQ
Ship	Greene King	Pubs & Full On	Greene King	CB 7 5HD
Ross Peers Sports Centre	Independent Free	Proprietary Club	Independent Free	CB 7 5HP
Soham Comrades Club	Independent Free	Registered Club	Independent Free	CB 7 5JG
Chequers	Punch Pub Company	Pubs & Full On	Punch Pub Company	CB 7 5NG
White Pheasant	Independent Free	Pubs & Full On	Independent Free	CB 7 5LQ
Crown	Admiral Taverns Ltd	Pubs & Full On	Admiral Taverns Ltd	CB 7 5NJ
Royal British Legion Club	Independent Free	Registered Club	Independent Free	CB 7 5NJ
Chippenham Bowls Club	Independent Free	Registered Club	Independent Free	CB 7 5PT
Tharp Arms	Greene King	Pubs & Full On	Greene King	CB 7 5PR
Rising Sun	Independent Free	Pubs & Full On	Independent Free	CB 7 5RT
Griffin	Independent Free	Pubs & Full On	Independent Free	CB 7 5RX
Merry Monk	Independent Free	Pubs & Full On	Independent Free	CB 7 5SB
Vaids Head	Independent Free	Pubs & Full On	Independent Free	CB 7 5XR
Natus Ficau Newmarket Sports Centre	Independent Free	Proprietary Club	Independent Free	CB 8 0EA
Cherry Tree	Trust Inns Limited	Pubs & Full On	Trust Inns Limited	CB 8 OEL
•				
Newmarket Lawn Tennis Club	Independent Free	Registered Club	Independent Free	CB 8 0NC
Cadogan Hotel	Independent Free	Pubs & Full On	Independent Free	CB 8 7AA
Studland Park Sports Club	Independent Free	Registered Club	Independent Free	CB 8 7RX
Bedford Lodge Hotel	Independent Free	Pubs & Full On	Independent Free	CB 8 7BX
White Horse	Star Pubs & Bars	Pubs & Full On	Star Pubs & Bars	CB 8 7EH
Rosery Country House Hotel	Independent Free	Residential	Independent Free	CB 8 7EH
White Swan	Wellington	Pubs & Full On	Wellington	CB 8 7EW
Wheatsheaf	Admiral Taverns Ltd	Pubs & Full On	Admiral Taverns Ltd	CB 8 7HA
George & Dragon	Independent Free	Pubs & Full On	Independent Free	CB 8 7LX
New Wellington	Greene King	Pubs & Full On	Greene King	CB 8 8AD
Cheveley Road Club	Independent Free	Registered Club	Independent Free	CB 8 8AD
Newmarket Cricket Club	Independent Free	Registered Club	Independent Free	CB 8 8BT
Montaz	Independent Free	Restaurant	Independent Free	CB 8 8DN
hree Horseshoes	Punch Pub Company	Pubs & Full On	Punch Pub Company	CB 8 8DL
Heath Court Hotel	Independent Free	Pubs & Full On	Independent Free	CB 8 8DY
Bushel	Greene King	Pubs & Full On	Greene King	CB 8 8EE
Newmarket Foresters Social Club	Independent Free	Registered Club	Independent Free	CB 8 8EN
Kings	Independent Free	Restaurant	Independent Free	CB 8 8EN
ymposium	Independent Free	Restaurant	Independent Free	CB 8 8EQ
	·	Pubs & Full On	•	CB 8 8EV
Jnique	*Other Small Retail Groups		*Other Small Retail Groups	
rince Of Wales	Punch Pub Company	Pubs & Full On	Punch Pub Company	CB 8 8HF
lational Horse Racing Museum	Independent Free	Pubs & Full On	Independent Free	CB 8 8JH
ockey Club Rooms	Independent Free	Proprietary Club	Independent Free	CB 8 8JL
Vhite Hart	Marston's	Pubs & Full On	Marston's	CB 8 8JP
rezzo	Prezzo plc	Restaurant	Prezzo plc	CB 8 8LT
rown Rooms Newmarket	Unknown	Pubs & Full On	Unknown	CB 8 8LB
iolden Lion	Wetherspoons GB	Pubs & Full On	Wetherspoons GB	CB 8 8LB
ull	Greene King	Pubs & Full On	Greene King	CB 8 8LB
Vaggon And Horses	Greene King	Pubs & Full On	Greene King	CB 8 8LB
Vildwood	Tasty	Restaurant	Tasty	CB 8 8LX
lew Astley Institute	Independent Free	Registered Club	Independent Free	CB 8 8N1
lewmarket Avenue Bowls Club	Independent Free	Registered Club	Independent Free	CB 8 9AY
Masonic Club	Independent Free	Registered Club	Independent Free	CB 8 9AE
ountain Restaurant	Independent Free	Restaurant	Independent Free	CB 8 9AP
Carram nestaurant	acpenaciic i i ce	nestaurant		CDODAF



CGA LICENCED PREMISES

 $@ \ 2023 \ CACI \ Limited \ and \ all \ other \ applicable \ third \ party \ notices \ (CGA) \ can \ be \ found \ at \ www.caci.co.uk/copyright notices.pdf$

Area: Base: P03614_Crown, Fordham, CB7 5NJ (5 Mile c

Great Britain 2022 Year:

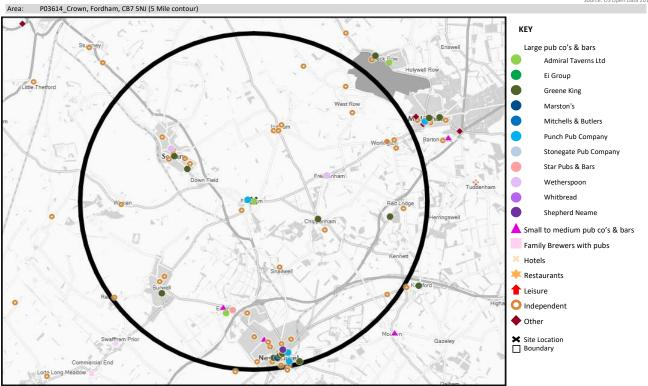
Licence Type	Profile	Per 1000 Pop (Area)	Per 1000 Pop (Base)	Index	0	100 200
Pubs & Full On	47	87.2	82.8	105		1
Proprietary Club	4	7.4	7.5	99		Ī
Registered Club	19	35.2	28.7	123		
Restaurant	14	26.0	32.5	80		
Residential	2	3.7	2.8	134		

Name	Description	License Type	Owner Name	Postcode
Yard	Greene King	Pubs & Full On	Greene King	CB 8 9AW
Golden Boar	Stonegate Pub Company	Pubs & Full On	Stonegate Pub Company	IP28 8HZ
Red Lodge Steakhouse And Bar	Greene King	Pubs & Full On	Greene King	IP28 8LB
Judes Ferry	Independent Free	Pubs & Full On	Independent Free	IP28 8PT
West Row Bowling Club	Independent Free	Registered Club	Independent Free	IP28 8QE
Mildenhall Speedway Club	Independent Free	Registered Club	Independent Free	IP28 8QU
Walnut Tree	*Other Small Retail Groups	Pubs & Full On	*Other Small Retail Groups	IP28 8RU
Worlington Hall Hotel	Independent Free	Pubs & Full On	Independent Free	IP28 8RX
Royal Worlington & Newmarket Golf Cl	l Independent Free	Registered Club	Independent Free	IP28 8SD
Comrades Club	Independent Free	Registered Club	Independent Free	CB 7 5RY
Gallery	Independent Free	Pubs & Full On	Independent Free	CB 8 8JH
Exning Road Working Mens Club	Independent Free	Registered Club	Independent Free	CB 8 0AB
Pizza Express	Hony Capital	Restaurant	Hony Capital	CB 8 8NA
Ali Taj	Independent Free	Restaurant	Independent Free	CB 7 5DS
Red Lodge Millenium Centre	Independent Free	Pubs & Full On	Independent Free	IP28 8JN
El Guaca Mexican Grill	Independent Free	Restaurant	Independent Free	CB 8 8LT
Worlington Cricket Club	Independent Free	Registered Club	Independent Free	IP28 8RU
Lancer	Independent Free	Restaurant	Independent Free	CB 8 8LB
Ormonde	Whitbread	Pubs & Full On	Whitbread	CB 8 8NY
Premier Inn	Whitbread Hotels	Pubs & Full On	Whitbread	CB 8 8NY
Newmarket Rugby Union Football Club	Independent Free	Registered Club	Independent Free	CB 8 ODJ
Pantry	Independent Free	Restaurant	Independent Free	CB 8 8EQ
A Tasca Cafe	Independent Free	Pubs & Full On	Independent Free	CB 7 5HE
Coyotes	Independent Free	Restaurant	Independent Free	CB 8 8LB
Mangiare	Independent Free	Restaurant	Independent Free	CB 8 8LT
Lanwades Hall	Independent Free	Pubs & Full On	Independent Free	CB 8 7UA



MAP OF AREA

© 2023 CACI Limited and all other applicable third party notices (CGA) can be found at www.caci.co.uk/copyrightnotices.pdf
Source: OS Open Data 2018





CATEGORY GROUP TYPE MAP WHAT IS ACORN?

ACORN CATEGORY PROFILE - HOUSEHOLDS

© 2025 CACI Limited and all other applicable third party notices (Acorn) can be found at www.caci.co.uk/copyrightnotices.pdf

Area: P03614_Crown, Fordham, CB7 5NJ (5 Mile contour)

Base: Great Britain

Base: Great Brita Year: 2022

corn Cat	egory D	escription	Area Profile	% for Area	% for Base	Index 0	100	200
<u>()</u>	1	Affluent Achievers	4,227	18.3	22.0	83		
0	2	Rising Prosperity	1,894	8.2	10.3	80		
6	3	Comfortable Communities	10,018	43.4	26.3	165		
\bigcirc	4	Financially Stretched	5,100	22.1	23.7	93		
0	5	Urban Adversity	1,813	7.9	17.4	45		
\bigcirc	6	Not Private Households	34	0.1	0.3	44		
o	Graph	1						





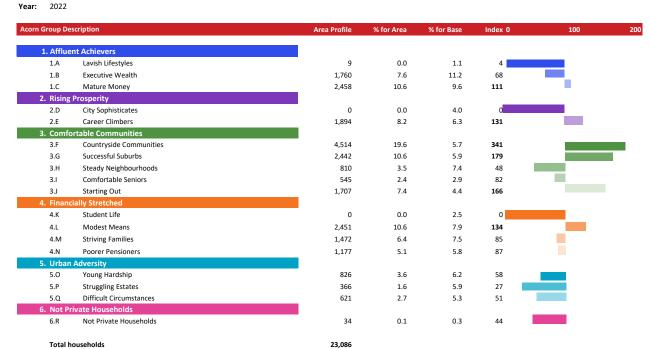
CATEGORY GROUP TYPE MAP WHAT IS ACORN?

ACORN GROUP PROFILE - HOUSEHOLDS

© 2025 CACI Limited and all other applicable third party notices (Acorn) can be found at www.caci.co.uk/copyrightnotices.pdf

Area: P03614_Crown, Fordham, CB7 5NJ (5 Mile contour)

Base: Great Britain



Acorn Group Pen Portrait





CATEGORY GROUP TYPE MAP WHAT IS ACORN?

ACORN TYPE PROFILE - HOUSEHOLDS

P03614 Crown, Fordham, CB7 5NJ (5 Mile contour) Area: corn Structure **Great Britain** Base: 2022 Profile % Year: Acorn Type Description 1.A Lavish Lifestyles 1.A.1 1.A.2 1.A.3 0.0 0.0 0.0 Exclusive enclaves Metropolitan money 0 0 9 0 0 5 0.2 0.9 Large house luxury 1.B Executive Wealth 323 53 74 **145** 31 1 59 1.B.4 Asset rich families 1.4 2.6 Asset rich families
Wealthy countryside commuters
Financially comfortable families
Affluent professionals
Prosperous suburban families
Well-off edge of towners 1.B.5 1.B.6 1.B.7 1.B.8 417 737 60 1.8 3.2 0.3 0.0 2.4 2.2 0.8 1.5 1.6 219 1.B.9 0.9 1.C Mature Money Better-off villagers 1.383 1.C.10 6.0 3.0 198 1.C.11 Settled suburbia, older people 1.C.12 Retired and empty nesters 1.C.13 Upmarket downsizers 0.3 2.2 2.2 59 505 511 171 Rising Prosperity
2.D City Sophisticates 2.D.14 Townhouse cosmopolitans 0 0.0 0.7 2.D.15 Younger professionals in smaller flats 2.D.16 Metropolitan professionals 2.D.17 Socialising young renters 0.0 0 0.8 Ö 0.0 1.0 2.E Career Climbers 2.E.18 2.E.19 Career driven young families First time buyers in small, modern homes 343 1,520 374 3.3 2.E.20 Mixed metropolitan areas 0 0.0 1.0 0 Comfortable Communities
3.F Countryside Communities 3.F.21 3.F.22 3.F.23 Farms and cottages Older couples and families in rural areas Owner occupiers in small towns and villages 1.4 5.7 12.5 93 **548 391** 1.5 1.0 3.2 3.G Successful Suburbs Comfortably-off families in modern housing 2.7 0.8 2.4 3.8 0.0 6.8 3.G.24 883 144 Larger family homes, multi-ethnic areas Semi-professional families, owner occupied neighbourhoods 3.G.26 1,559 280 3.H Steady Neighbourhoods 3.H.27 Suburban semis, conventional attitudes
3.H.28 Owner occupied terraces, average income
3.H.29 Established suburbs, older families 16 43 643 0.2 2.8 1.6 2.3 12 **120** 3.I Comfortable Seniors Older people, neat and tidy neighbourhoods 442 1.9 0.4 2.4 0.5 92 3.1.31 Elderly singles in purpose-built accommodation 103 3.J Starting Out Educated families in terraces, young children Smaller houses and starter homes 395 1,312 81 **245** 4.K Student Life Student flats and halls of residence 4.K.34 0 0.0 0.4 0 0 0 4.K.35 Term-time terraces 4.K.36 Educated young people in flats and tenements 0.3 0.0 ō 4.L Modest Means Low cost flats in suburban areas Semi-skilled workers in traditional neighbourhoods Fading owner occupied terraces 540 1,124 1.4 2.6 2.9 1.0 163 185 118 787 3.4 0.0 High occupancy terraces, culturally diverse family areas 4.L.40 0 4.M Striving Families 4.M.41 Labouring semi-rural estates 4.M.42 Struggling young families in post-war terraces 4.M.43 Families in right-to-buy estates 4.M.44 Post-war estates, limited means 3.4 0.9 0.9 1.6 1.6 2.1 2.2 213 57 45 52 777 218 212 265 1.1 4.N Poorer Pensioners 4.N.45 Pensioners in social housing, semis and terraces 4.N.46 Elderly people in social rented flats 4.N.47 Low income older people in smaller semis 4.N.48 Pensioners and singles in social rented flats 86 156 0.7 0.8 105 0.5 110 87 571 345 5.0 Young Hardship Young families in low cost private flats 5.O.50 5.O.51 Struggling younger people in mixed tenure Young people in small, low cost terraces 299 194 1.3 1.8 2.3 73 37 5.P Struggling Estates Poorer families, many children, terraced housing Low income terraces Multi-ethnic, purpose-built estates Deprived and ethnically diverse in flats Low income large families in social rented semis 5.P.52 5.P.53 5.P.54 5.P.55 103 0 0 0.4 0.0 0.0 0.0 1.1 28 0 0 0 71 263 5.P.56 1.6 5.Q Difficult Circumstances 5.Q.57 Social rented flats, families and single parents 5.Q.58 Singles and young families, some receiving benefits 5.Q.59 Deprived areas and high-rise flats 318 91 31 38 6.R Not Private Households Active communal population 0.1 0.1 0 103 14 20 0.1 6.R.61 6.R.62 Inactive communal population 32 0 Business areas without resident population

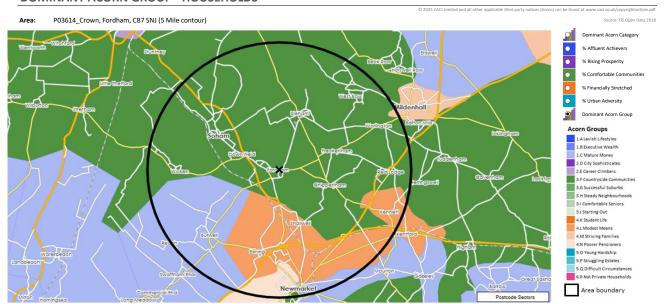
Total households

23,086





DOMINANT ACORN GROUP - HOUSEHOLDS





WHAT IS ACORN? GROUP CATEGORY TYPE MAP

