

CGA LICENCED PREMISES

© 2024 CACI Limited and all other applicable third party notices (CGA) can be found at www.caci.co.uk/copyrightnotices.pdf

Area: P04569_Ship Inn, Hull, HU7 0BH (1 Mile cont Base: Great Britain

Year: 2023

Licence Type	Profile	Per 1000 Pop (Area)	Per 1000 Pop (Base)	Index	0	100	200
Pubs & Full On	8	34.0	81.7	42			
Proprietary Club	3	12.8	7.3	175			
Registered Club	1	4.3	28.2	15			
Restaurant	1	4.3	32.1	13			
Residential	0	0.0	2.7	0			

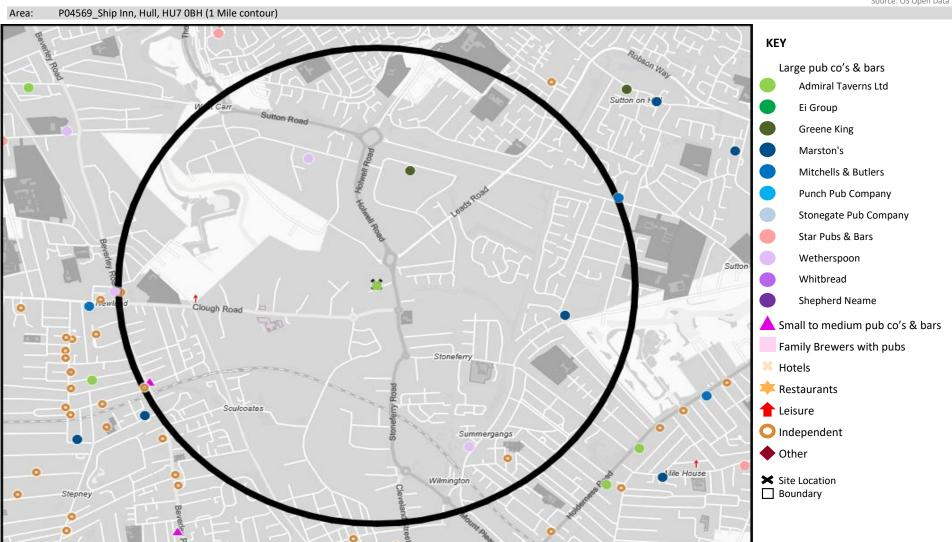
Name	Description	License Type	Owner Name	Postcode
Whistling Goose	Greene King	Pubs & Full On	Greene King	HU 7 0XF
Harry Pursey	Amber Taverns	Pubs & Full On	Amber Taverns	HU 5 1LN
Ship Inn	Admiral Taverns Ltd	Pubs & Full On	Admiral Taverns Ltd	HU 7 0BH
Pelican	Marston's	Pubs & Full On	Marston's	HU 8 0EA
Sutton Fields	Stonegate Pub Company	Pubs & Full On	Stonegate Pub Company	HU 7 0YN
Buzz Bingo	Gala Group	Proprietary Club	Gala Group	HU 7 0YN
Buckingham Club	Independent Free	Registered Club	Independent Free	HU 8 8TN
Punchbowl	Stonegate Pub Company	Pubs & Full On	Stonegate Pub Company	HU 8 7TH
Mayfair Hotel	Independent Free	Pubs & Full On	Independent Free	HU 5 1LD
Mecca Bingo	Rank	Proprietary Club	Rank	HU 6 7PE
Dancing Goat	Independent Free	Pubs & Full On	Independent Free	HU 6 7LG
Soccer Kings	Independent Free	Proprietary Club	Independent Free	HU 7 0YN
Home	Independent Free	Restaurant	Independent Free	HU 5 1LD



MAP OF AREA

© 2024 CACI Limited and all other applicable third party notices (CGA) can be found at www.caci.co.uk/copyrightnotices.pdf

Source: OS Open Data 2018







CATEGORY GROUP TYPE MAP WHAT IS ACORN?

ACORN CATEGORY PROFILE - HOUSEHOLDS

© 2024 CACI Limited and all other applicable third party notices (Acorn) can be found at www.caci.co.uk/copyrightnotices.pd

Area: P04569_Ship Inn, Hull, HU7 0BH (1 Mile contour)

Base: Great B Year: 2023

Acorn Cat	egory D	escription	Area Profile	% for Area	% for Base	Index 0	100	200
0	1	Affluent Achievers	197	2.0	22.1	9		
0	2	Rising Prosperity	0	0.0	10.2	0		
	3	Comfortable Communities	2,736	27.8	26.5	105		
(4	Financially Stretched	2,842	28.9	23.7	122		
\bigcirc	5	Urban Adversity	4,034	41.0	17.2	239		
0	6	Not Private Households	22	0.2	0.3	65		
	Graph	1						









CATEGORY GROUP TYPE MAP WHAT IS ACORN?

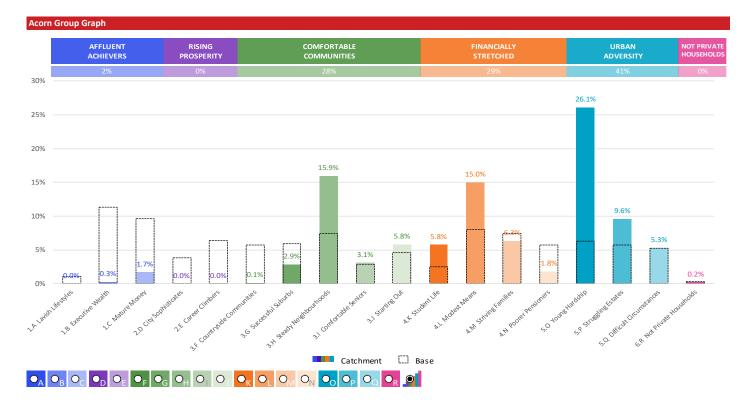
ACORN GROUP PROFILE - HOUSEHOLDS

© 2024 CACI Limited and all other applicable third party notices (Acorn) can be found at www.caci.co.uk/copyrightnotices.pdf

Area: P04569_Ship Inn, Hull, HU7 0BH (1 Mile contour)

Base: Great Britain Year: 2023

Group Description		Area Profile	% for Area	% for Base	Index 0	100	200
1. Affluent Achievers							
1.A Lavish Lifestyle	s	0	0.0	1.1	0		
1.B Executive Wea	lth	30	0.3	11.3	3		
1.C Mature Money	•	167	1.7	9.6	18		
2. Rising Prosperity							
2.D City Sophistica	tes	0	0.0	3.8	0		
2.E Career Climbe	s	0	0.0	6.4	0		
3. Comfortable Commun	ities						
3.F Countryside Co	mmunities	10	0.1	5.7	2		
 3.G Successful Sub 	urbs	282	2.9	6.0	48		
3.H Steady Neighb	ourhoods	1,568	15.9	7.4	215		
3.I Comfortable S	eniors	304	3.1	2.9	108		
3.J Starting Out		572	5.8	4.6	128		
I. Financially Stretched							
4.K Student Life		568	5.8	2.5	230		
4.L Modest Means	1	1,472	15.0	8.0	188		
4.M Striving Familie	es	624	6.3	7.4	85		
4.N Poorer Pension	ners	178	1.8	5.8	31		
5. Urban Adversity							
5.0 Young Hardshi	0	2,569	26.1	6.3	418		
5.P Struggling Esta	tes	944	9.6	5.7	168		
5.Q Difficult Circur	nstances	521	5.3	5.2	101		
6. Not Private Household	s						
6.R Not Private Ho	useholds	22	0.2	0.3	65		
Total households		9,831					







CATEGORY GROUP TYPE MAP WHAT IS ACORN?

ACORN TYPE PROFILE - HOUSEHOLDS

P04569_Ship Inn, Hull, HU7 0BH (1 Mile contour)

© 2024 CACI Limited and all other applicable third party notices (Acorn) can be found at www.caci.co.uk/copyrightnotices.pdf

Base: Great Britain



se: Great Britain ar: 2023							Index Pofile %
orn Type Description			Area Profile	% for Area	% for Base	Index	0 100
Affluent Achievers 1.A Lavish Lifestyles	1.A.1	Exclusive enclaves	0	0.0	0.1	0	
4.P. Francisco Marillo	1.A.2	Metropolitan money Large house luxury	0	0.0 0.0	0.1 0.9	0	
1.B Executive Wealth	1.B.5 1.B.6 1.B.7 1.B.8	Asset rich families Wealthy countryside commuters Financially comfortable families Affluent professionals Prosperous suburban families Well-off edge of towners	0 0 30 0 0	0.0 0.0 0.3 0.0 0.0 0.0	2.6 2.5 2.2 0.9 1.5 1.6	0 0 14 0 0	
1.C Mature Money	1.C.11 1.C.12	Better-off villagers Settled suburbia, older people Retired and empty nesters Upmarket downsizers	0 167 0 0	0.0 1.7 0.0 0.0	3.1 2.8 2.5 1.3	0 60 0	
Rising Prosperity 2.D City Sophisticates							
2.E Career Climbers	2.D.15 2.D.16	Townhouse cosmopolitans Younger professionals in smaller flats Metropolitan professionals Socialising young renters	0 0 0 0	0.0 0.0 0.0 0.0	0.7 1.5 0.7 1.0	0 0 0 0	
	2.E.19	Career driven young families First time buyers in small, modern homes Mixed metropolitan areas	0 0 0	0.0 0.0 0.0	2.0 3.4 1.0	0 0 0	
Comfortable Communities 3.F Countryside Communities	2 5 24	Forms and settoges	•	0.0	4.5	0	
3.G Successful Suburbs	3.F.22	Farms and cottages Older couples and families in rural areas Owner occupiers in small towns and villages	0 0 10	0.0 0.0 0.1	1.5 1.0 3.2	0 0 3	
3.H Steady Neighbourhoods	3.G.25	Comfortably-off families in modern housing Larger family homes, multi-ethnic areas Semi-professional families, owner occupied neighbourhoods	268 0 14	2.7 0.0 0.1	2.7 0.8 2.4	101 0 6	
	3.H.28	Suburban semis, conventional attitudes Owner occupied terraces, average income Established suburbs, older families	1,310 158 100	13.3 1.6 1.0	3.5 1.6 2.3	384 100 43	
3.I Comfortable Seniors		Older people, neat and tidy neighbourhoods Elderly singles in purpose-built accommodation	304 0	3.1 0.0	2.4 0.5	130 0	
3.J Starting Out		Educated families in terraces, young children Smaller houses and starter homes	204 368	2.1 3.7	2.2 2.4	96 156	_
Financially Stretched 4.K Student Life	4 1/ 24	Charlest flate and hallon formidance	445	4.5	0.2	440	
4.L Modest Means	4.K.35	Student flats and halls of residence Term-time terraces Educated young people in flats and tenements	145 423 0	1.5 4.3 0.0	0.3 0.2 1.9	440 1,728 0	
	4.L.38 4.L.39	Low cost flats in suburban areas Semi-skilled workers in traditional neighbourhoods Fading owner occupied terraces High occupancy terraces, culturally diverse family areas	20 476 976 0	0.2 4.8 9.9 0.0	1.4 2.6 2.9 1.0	14 184 340 0	_
I.M Striving Families	4.M.42 4.M.43	Labouring semi-rural estates Struggling young families in post-war terraces Families in right-to-buy estates Post-war estates, limited means	0 108 102 414	0.0 1.1 1.0 4.2	1.6 1.6 2.0 2.2	0 67 51 194	=_
4.N Poorer Pensioners	4.N.45 4.N.46 4.N.47	Pensioners in social housing, semis and terraces Elderly people in social rented flats Low income older people in smaller semis Pensioners and singles in social rented flats	29 61 13 75	0.3 0.6 0.1 0.8	0.8 1.0 2.2 1.7	37 60 6 45	
Urban Adversity 5.O Young Hardship							
5.P Struggling Estates	5.0.50	Young families in low cost private flats Struggling younger people in mixed tenure Young people in small, low cost terraces	80 68 2,421	0.8 0.7 24.6	2.2 1.8 2.3	37 38 1,087	
on Sauggmig Estates	5.P.53 5.P.54 5.P.55	Poorer families, many children, terraced housing Low income terraces Multi-ethnic, purpose-built estates Deprived and ethnically diverse in flats Low income large families in social rented semis	924 1 0 0 19	9.4 0.0 0.0 0.0 0.0	1.6 0.8 1.0 0.7 1.6	602 1 0 0 12	
5.Q Difficult Circumstances	5.Q.58	Social rented flats, families and single parents Singles and young families, some receiving benefits Deprived areas and high-rise flats	37 397 87	0.4 4.0 0.9	1.5 1.8 2.0	25 229 45	=-
Not Private Households 6.R Not Private Households							
	6.R.61	Active communal population Inactive communal population Business areas without resident population	0 22 0	0.0 0.2 0	0.1 0.3 0	0 79 0	
		Total households	9,831				





CATEGORY GROUP TYPE MAP WHAT IS ACORN?

DOMINANT ACORN GROUP - HOUSEHOLDS

 $@\ 2024\ CACI\ Limited\ and\ all\ other\ applicable\ third\ party\ notices\ (Acorn)\ can\ be\ found\ at\ www.caci.co.uk/copyright notices.pdf$

Source: OS Open Data 2018 P04569 Ship Inn, Hull, HU7 0BH (1 Mile contour) Area: Dominant Acorn Category 0 % Affluent Achievers 0 % Rising Prosperity % Comfortable Communities % Financially Stretched 0 % Urban Adversity Dominant Acorn Group **Acorn Groups** 1.A Lavish Lifestyles 1.B Executive Wealth 1.C Mature Money 2.D City Sophisticates 2.E Career Climbers 3.F Countryside Communities 3.G Successful Suburbs 3.H Steady Neighbourhoods 3.I Comfortable Seniors 3.J Starting Out 4.K Student Life 4.L Modest Means 4.M Striving Families 4.N Poorer Pensioners 5.0 Young Hardship 5.P Struggling Estates 5.Q Difficult Circumstances 6.R Not Private Households Area boundary

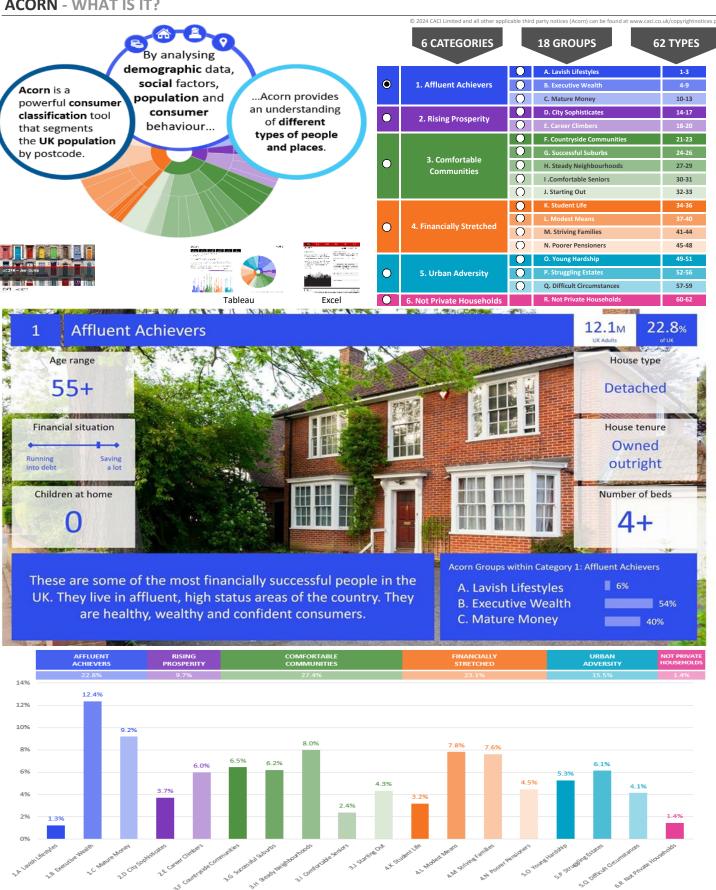






CATEGORY **GROUP** TYPE MAP WHAT IS ACORN?

ACORN - WHAT IS IT?



United Kingdom



MAP OF AREA

© 2024 CACI Limited and all other applicable third party notices can be found at www.caci.co.uk/copyrightnotices.pdf

Source: OS Open Data 2018

Area: P04569_Ship Inn, Hull, HU7 0BH (1 Mile contour) Clough Road