

CGA LICENCED PREMISES

© 2024 CACI Limited and all other applicable third party notices (CGA) can be found at www.caci.co.uk/copyrightnotices.pdf

Area: P04455_Black Swan, Wakefield, WF1 1UY (1 Great Britain

Base: 2023 Year:

Licence Type	Profile	Per 1000 Pop (Area)	Per 1000 Pop (Base)	Index	0	100	200
Pubs & Full On	63	208.1	81.7	255			
Proprietary Club	8	26.4	7.3	363			
Registered Club	10	33.0	28.2	117			
Restaurant	27	89.2	32.1	278			
Residential	1	3.3	2.7	123			

Name	Description	License Type	Owner Name	Postcode
Eastmoor Amateur Rugby League Footl	b:Independent Free	Registered Club	Independent Free	WF 1 4RD
Union Bank	Stonegate Pub Company	Pubs & Full On	Stonegate Pub Company	WF 1 1BW
Hogarths	Amber Taverns	Pubs & Full On	Amber Taverns	WF 1 1BW
After Dark	Independent Free	Proprietary Club	Independent Free	WF 1 1BW
Establishment	Independent Free	Pubs & Full On	Independent Free	WF 1 1EP
Harewood Arms	*Other Small Retail Groups	Pubs & Full On	*Other Small Retail Groups	WF 1 1JG
Gala Bingo	Gala Group	Proprietary Club	Gala Group	WF 1 1JN
Reflex	Stonegate Pub Company	Proprietary Club	Stonegate Pub Company	WF 1 1BW
Reflections	Stonegate Pub Company	Pubs & Full On	Stonegate Pub Company	WF 1 1JZ
Raven	Stonegate Pub Company	Pubs & Full On	Stonegate Pub Company	WF 1 1PJ
Black Rock Hotel	Star Pubs & Bars	Pubs & Full On	Star Pubs & Bars	WF 1 1PQ
Wakefield Constituency Labour Club	Independent Free	Registered Club	Independent Free	WF 1 1QN
Rainbow	Stonegate Pub Company	Pubs & Full On	Stonegate Pub Company	WF 1 1SA
Sunset Goa	Independent Free	Restaurant	Independent Free	WF 1 1TS
Black Swan	Admiral Taverns Ltd	Pubs & Full On	Admiral Taverns Ltd	WF 1 1UY
New Union	Marston's	Pubs & Full On	Marston's	WF 1 1UZ
Hideout	Independent Free	Pubs & Full On	Independent Free	WF 1 1XQ
Lala's	Independent Free	Restaurant	Independent Free	WF 1 1XQ
Black Horse	Stonegate Pub Company	Pubs & Full On	Stonegate Pub Company	WF 1 1XR
Ruby Lou's Bar	Star Pubs & Bars	Pubs & Full On	Star Pubs & Bars	WF 1 1YB
Wakefield College	Independent Free	Registered Club	Independent Free	WF 1 2DH
Barristers	Independent Free	Pubs & Full On	Independent Free	WF 1 2ED
Wakefield Town Hall	Independent Free	Pubs & Full On	Independent Free	WF 1 2HQ
Capri	Capri Group	Restaurant	Capri Group	WF 1 2QF
Inns Of Court	Marston's	Pubs & Full On	Marston's	WF 1 2SR
West House Hotel	Independent Free	Pubs & Full On	Independent Free	WF 1 2TE
Priory	Independent Free	Pubs & Full On	Independent Free	WF 1 2TJ
Griffin Inn	Stonegate Pub Company	Pubs & Full On	Stonegate Pub Company	WF 1 3AD
Talbot & Falcon	Star Pubs & Bars	Pubs & Full On	Star Pubs & Bars	WF 1 3AP
Bella Roma	Independent Free	Restaurant	Independent Free	WF 1 3AY
College	Marston's	Pubs & Full On	Marston's	WF 1 3QT
Wakefield Sports Club	Independent Free	Registered Club	Independent Free	WF 1 3RF
Fox & Grapes	Independent Free	Pubs & Full On	Independent Free	WF 1 4LH
Butchers Arms	Unknown	Pubs & Full On	Unknown	WF 1 4LH
Wharfside	Independent Free	Pubs & Full On	Independent Free	WF 1 5RL
Wakefield Thornes Cricket Club	Independent Free	Registered Club	Independent Free	WF 2 7RU
Magnet Hotel	Stonegate Pub Company	Pubs & Full On	Stonegate Pub Company	WF 2 8DA
Holmfield Arms	Greene King	Pubs & Full On	Greene King	WF 2 8DY
Queens Arms	Stonegate Pub Company	Pubs & Full On	Stonegate Pub Company	WF 2 8ED
Redoubt	Punch Pub Company	Pubs & Full On	Punch Pub Company	WF 2 8TS
Westgate Common Working Mens Club	Independent Free	Registered Club	Independent Free	WF 2 8TW
Balne Lane Working Mens Club	Independent Free	Registered Club	Independent Free	WF 2 9AN
St Michaels Snooker Club	Independent Free	Proprietary Club	Independent Free	WF 2 9NW
Scarborough Arms	*Other Small Retail Groups	Pubs & Full On	*Other Small Retail Groups	WF 2 9PP
White Hart	Ei Group	Pubs & Full On	Ei Group	WF 2 9RL
Waterloo	Admiral Taverns Ltd	Pubs & Full On	Admiral Taverns Ltd	WF 2 9RL
Wagon	Stonegate Pub Company	Pubs & Full On	Stonegate Pub Company	WF 2 9RQ
Henry Boons	Clark Pub Company Ltd	Pubs & Full On	Clark Pub Company Ltd	WF 2 9SR
Swan	Unknown	Pubs & Full On	Unknown	WF 2 9SF
Strafford Arms	Stonegate Pub Company	Pubs & Full On	Stonegate Pub Company	WF 1 1HA
Territorial Army Centre Wakefield	Independent Free	Registered Club	Independent Free	WF 1 1DW
Red Lion	Blackrose Ltd	Pubs & Full On	Blackrose Ltd	WF 2 0EE
Calder And Hops	Marston's	Pubs & Full On	Marston's	WF 1 3AP



CGA LICENCED PREMISES

© 2024 CACI Limited and all other applicable third party notices (CGA) can be found at www.caci.co.uk/copyrightnotices.pdf

Area: P04455_Black Swan, Wakefield, WF1 1UY (1

Base: Great Britain Year: 2023

Licence Type	Profile	Per 1000 Pop (Area)	Per 1000 Pop (Base)	Index	0	100 200
Pubs & Full On	63	208.1	81.7	255		
Proprietary Club	8	26.4	7.3	363		
Registered Club	10	33.0	28.2	117		
Restaurant	27	89.2	32.1	278		
Residential	1	3.3	2.7	123		

Name	Description	License Type	Owner Name	Postcode
Fernandes Brewery Tap & Bier Keller	Ossett Brewery	Pubs & Full On	Ossett Brewery	WF 1 1UA
Harry's Bar	Independent Free	Pubs & Full On	Independent Free	WF 1 1EL
Fino	Independent Free	Restaurant	Independent Free	WF 1 3BP
Crux & Juju	Independent Free	Pubs & Full On	Independent Free	WF 1 1BD
Six Chimneys	Wetherspoons GB	Pubs & Full On	Wetherspoons GB	WF 1 1HX
Express By Holiday Inn	Atlas Hotels	Pubs & Full On	Atlas Hotels	WF 1 1JU
Theatre Royal & Opera House	Independent Free	Pubs & Full On	Independent Free	WF 1 2TE
Wakefield Centre For The Deaf	Independent Free	Registered Club	Independent Free	WF 1 1LR
Grill Pit	Independent Free	Restaurant	Independent Free	WF 1 1HB
Stanley View Guest House	Independent Free	Residential	Independent Free	WF 1 4AE
Club Nocturno	Independent Free	Proprietary Club	Independent Free	WF 1 1XQ
Old Printworks	Independent Free	Pubs & Full On	Independent Free	WF 1 1EL
Shooters Pool Lounge Bar	Independent Free	Pubs & Full On	Independent Free	WF 1 1SP
Robatory	Independent Free	Restaurant	Independent Free	WF 1 3BJ
Velvet	Independent Free	Pubs & Full On	Independent Free	WF 1 1JR
Lockwood	Independent Free	Pubs & Full On	Independent Free	WF 1 1HA
Tryst	*Other Small Retail Groups	Pubs & Full On	*Other Small Retail Groups	WF 1 1XQ
Ale House	Independent Free	Pubs & Full On	Independent Free	WF 1 1PB
Blind Pig	Independent Free	Pubs & Full On	Independent Free	WF 1 1HB
Red Cafe-Bar & Restaurant	*Other Small Retail Groups	Pubs & Full On	*Other Small Retail Groups	WF 1 1UQ
Mecca Bingo	Rank	Proprietary Club	Rank	WF 2 9SE
Moodys	Independent Free	Pubs & Full On	Independent Free	WF 1 1JZ
Syhiba Restaurant	Independent Free	Restaurant	Independent Free	WF 1 1LW
Prego	Independent Free	Restaurant	Independent Free	WF 1 1EL
Dolce Vita Restaurant	Independent Free	Restaurant	Independent Free	WF 1 1ED
Velvet	Independent Free	Pubs & Full On	Independent Free	WF 1 1DH
Thai on the Square	Thai Square Restaurants	Restaurant	Thai Square Restaurants	WF 1 1PQ
Nandos	Nandos Restaurants	Restaurant	Nandos Restaurants	WF 2 9SD
Нор	Ossett Brewery	Pubs & Full On	Ossett Brewery	WF 1 1EH
Smokehouse	Independent Free	Restaurant	Independent Free	WF 1 2ED
St Michaels Cricket Club	Independent Free	Registered Club	Independent Free	WF 2 8DA
Bar Street	Independent Free	Pubs & Full On	Independent Free	WF 2 9RL
Stereo	Independent Free	Pubs & Full On	Independent Free	WF 1 1DH
Casa Peri Peri	Estabulo Ltd	Restaurant	Estabulo Ltd	WF 1 3AE
Hepworth	Independent Free	Pubs & Full On	Independent Free	WF 1 5AW
Pizza Hut	Pizza Hut UK Ltd	Restaurant	Pizza Hut UK Ltd	WF 2 9SH
Red Chilli Ii	Independent Free	Restaurant	Independent Free	WF 1 1TU
Rustico	Independent Free	Restaurant	Independent Free	WF 1 3BJ
Iris	Independent Free	Restaurant	Independent Free	WF 1 1HA
Olive Meze	Independent Free	Restaurant	Independent Free	WF 1 3BJ
Counting House	Independent Free	Pubs & Full On	Independent Free	WF 1 1EP
Sun Lane Leisure	Independent Free	Proprietary Club	Independent Free	WF 1 1JB
Unity Hall	Independent Free	Pubs & Full On	Independent Free	WF 1 1EP
Bar Mex	Independent Free	Pubs & Full On	Independent Free	WF 1 3LR
Bengal Palace	Independent Free	Restaurant	Independent Free	WF 1 1ED
Duchniaks	Independent Free	Restaurant	Independent Free	WF 1 1UF
Estabulo	Estabulo Ltd	Restaurant	Estabulo Ltd	WF 1 2TS
Qubana	Independent Free	Restaurant	Independent Free	WF 1 2EL
Kindred Spirit	Independent Free	Proprietary Club	Independent Free	WF 1 1BD
Supper Club	Independent Free	Pubs & Full On	Independent Free	WF 1 1UY
Lobby 1867	Independent Free	Restaurant	Independent Free	WF 1 1EP
Gyros Bros	Independent Free	Restaurant	Independent Free	WF 1 2HB
Yorkshire Deli	Independent Free	Restaurant	Independent Free	WF 1 3BX



CGA LICENCED PREMISES

© 2024 CACI Limited and all other applicable third party notices (CGA) can be found at www.caci.co.uk/copyrightnotices.pdf

Area: P04455_Black Swan, Wakefield, WF1 1UY (1
Base: Great Britain
Year: 2023

Licence Type	Profile	Per 1000 Pop (Area)	Per 1000 Pop (Base)	Index	0	100 200
Pubs & Full On	63	208.1	81.7	255		
Proprietary Club	8	26.4	7.3	363		
Registered Club	10	33.0	28.2	117		
Restaurant	27	89.2	32.1	278		
Residential	1	3.3	2.7	123		

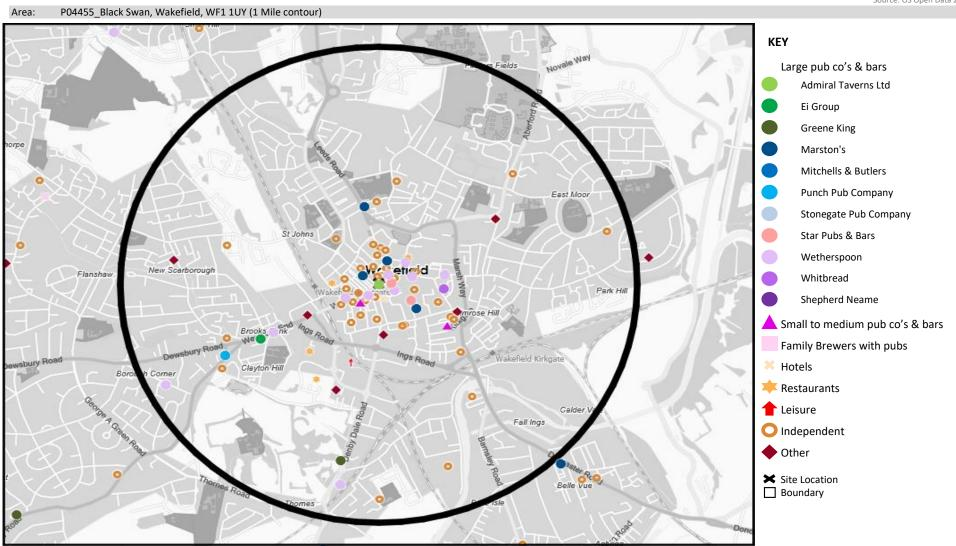
Name	Description	License Type	Owner Name	Postcode
Providence	Independent Free	Pubs & Full On	Independent Free	WF 1 3BG
Jock's Cavern	Independent Free	Pubs & Full On	Independent Free	WF 1 1HB
Belluccis	Independent Free	Restaurant	Independent Free	WF 1 3BJ



MAP OF AREA

© 2024 CACI Limited and all other applicable third party notices (CGA) can be found at www.caci.co.uk/copyrightnotices.pdf

Source: OS Open Data 2018







CATEGORY GROUP TYPE MAP WHAT IS ACORN?

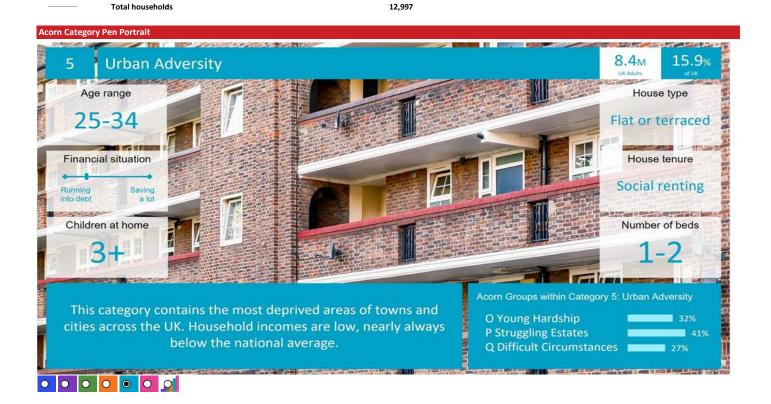
ACORN CATEGORY PROFILE - HOUSEHOLDS

© 2024 CACI Limited and all other applicable third party notices (Acorn) can be found at www.caci.co.uk/copyrightnotices.pd

Area: P04455_Black Swan, Wakefield, WF1 1UY (1 Mile contour)

Base: Great Year: 2023

Acorn Cat	egory D	escription	Area Profile	% for Area	% for Base	Index 0	100	200
0	1	Affluent Achievers	677	5.2	22.1	24		
Ō	2	Rising Prosperity	977	7.5	10.2	74		
0	3	Comfortable Communities	2,331	17.9	26.5	68		
\bigcirc	4	Financially Stretched	3,553	27.3	23.7	115		
<u> </u>	5	Urban Adversity	5,430	41.8	17.2	243		
0	6	Not Private Households	29	0.2	0.3	65		
O	Graph	'n						









CATEGORY GROUP TYPE MAP WHAT IS ACORN?

ACORN GROUP PROFILE - HOUSEHOLDS

© 2024 CACI Limited and all other applicable third party notices (Acorn) can be found at www.caci.co.uk/copyrightnotices.pdf

Area: P04455_Black Swan, Wakefield, WF1 1UY (1 Mile contour)
Base: Great Britain

Year: 2023

Group Des	cription	Area Profile	% for Area	% for Base	Index 0	100	
1. Affluen	t Achievers						
1.A	Lavish Lifestyles	0	0.0	1.1	0		
1.B	Executive Wealth	219	1.7	11.3	15		
1.C	Mature Money	458	3.5	9.6	37		
2. Rising F	Prosperity						
2.D	City Sophisticates	43	0.3	3.8	9		
2.E	Career Climbers	934	7.2	6.4	113		
3. Comfor	table Communities						
3.F	Countryside Communities	5	0.0	5.7	1		
3.G	Successful Suburbs	347	2.7	6.0	45		
3.H	Steady Neighbourhoods	628	4.8	7.4	65		
3.1	Comfortable Seniors	220	1.7	2.9	59		
3.J	Starting Out	1,131	8.7	4.6	191		
4. Financi	ally Stretched						
4.K	Student Life	316	2.4	2.5	97	1	
4.L	Modest Means	1,418	10.9	8.0	137		
4.M	Striving Families	617	4.7	7.4	64		
4.N	Poorer Pensioners	1,202	9.2	5.8	161		
5. Urban /	Adversity						
5.0	Young Hardship	2,399	18.5	6.3	295		
5.P	Struggling Estates	1,551	11.9	5.7	209		
5.Q	Difficult Circumstances	1,480	11.4	5.2	217		
6. Not Pri	vate Households						
6.R	Not Private Households	29	0.2	0.3	65		

Acorn Group Pen Portrait





CATEGORY GROUP TYPE MAP WHAT IS ACORN?

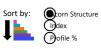
ACORN TYPE PROFILE - HOUSEHOLDS

P04455_Black Swan, Wakefield, WF1 1UY (1 Mile contour)

Base: Great Britain

2023 Year:





							Pofile %
orn Type Description			Area Profile	% for Area	% for Base	Index	0 100
Affluent Achievers 1.A Lavish Lifestyles							
1.B Executive Wealth	1.A.1 1.A.2 1.A.3	Exclusive enclaves Metropolitan money Large house luxury	0 0 0	0.0 0.0 0.0	0.1 0.1 0.9	0 0 0	
1.C Mature Money	1.B.4 1.B.5 1.B.6 1.B.7 1.B.8 1.B.9	Asset rich families Wealthy countryside commuters Financially comfortable families Affluent professionals Prosperous suburban families Well-off edge of towners	56 0 29 0 72 62	0.4 0.0 0.2 0.0 0.6 0.5	2.6 2.5 2.2 0.9 1.5 1.6	16 0 10 0 36 30	=
a.c. Mature Money	1.C.12	Better-off villagers Settled suburbia, older people Retired and empty nesters Upmarket downsizers	8 358 92 0	0.1 2.8 0.7 0.0	3.1 2.8 2.5 1.3	2 98 29 0	
Rising Prosperity D City Sophisticates							
	2.D.15 2.D.16	Townhouse cosmopolitans Younger professionals in smaller flats Metropolitan professionals Socialising young renters	0 0 0 43	0.0 0.0 0.0 0.3	0.7 1.5 0.7 1.0	0 0 0 34	
P.E. Career Climbers Comfortable Communities	2.E.19	Career driven young families First time buyers in small, modern homes Mixed metropolitan areas	32 902 0	0.2 6.9 0.0	2.0 3.4 1.0	12 205 0	
B.F Countryside Communities	3.F 21	Farms and cottages	0	0.0	1.5	0	
.G Successful Suburbs	3.F.22 3.F.23	Older couples and families in rural areas Owner occupiers in small towns and villages	0 5	0.0 0.0	1.0 3.2	0 1	
.H Steady Neighbourhoods	3.G.25	Comfortably-off families in modern housing Larger family homes, multi-ethnic areas Semi-professional families, owner occupied neighbourhoods	240 31 76	1.8 0.2 0.6	2.7 0.8 2.4	68 29 24	
	3.H.28	Suburban semis, conventional attitudes Owner occupied terraces, average income Established suburbs, older families	494 70 64	3.8 0.5 0.5	3.5 1.6 2.3	110 34 21	=
3.I Comfortable Seniors 3.J Starting Out	3.I.30 3.I.31	Older people, neat and tidy neighbourhoods Elderly singles in purpose-built accommodation	195 25	1.5 0.2	2.4 0.5	63 40	_
ou starting out	3.J.32 3.J.33	Educated families in terraces, young children Smaller houses and starter homes	765 366	5.9 2.8	2.2 2.4	274 117	_
Financially Stretched K Student Life							
L Modest Means	4.K.35	Student flats and halls of residence Term-time terraces Educated young people in flats and tenements	0 0 316	0.0 0.0 2.4	0.3 0.2 1.9	0 0 126	_
	4.L.37 4.L.38 4.L.39 4.L.40	Low cost flats in suburban areas Semi-skilled workers in traditional neighbourhoods Fading owner occupied terraces High occupancy terraces, culturally diverse family areas	127 361 432 498	1.0 2.8 3.3 3.8	1.4 2.6 2.9 1.0	68 106 114 386	- 1
M Striving Families	4.M.42 4.M.43	Labouring semi-rural estates Struggling young families in post-war terraces Families in right-to-buy estates Post-war estates, limited means	12 5 411 189	0.1 0.0 3.2 1.5	1.6 1.6 2.0 2.2	6 2 155 67	
N Poorer Pensioners	4.N.46 4.N.47	Pensioners in social housing, semis and terraces Elderly people in social rented flats Low income older people in smaller semis Pensioners and singles in social rented flats	10 134 281 777	0.1 1.0 2.2 6.0	0.8 1.0 2.2 1.7	10 100 97 350	
Urban Adversity O Young Hardship	5.0.40	Manual facilities in law and a single flate	664		2.2	224	
.P Struggling Estates	5.0.50	Young families in low cost private flats Struggling younger people in mixed tenure Young people in small, low cost terraces	664 792 943	5.1 6.1 7.3	2.2 1.8 2.3	234 339 320	
	5.P.53 5.P.54 5.P.55	Poorer families, many children, terraced housing Low income terraces Multi-ethnic, purpose-built estates Deprived and ethnically diverse in flats Low income large families in social rented semis	99 1 0 2 1,449	0.8 0.0 0.0 0.0 11.1	1.6 0.8 1.0 0.7 1.6	49 1 0 2 697	=_
.Q Difficult Circumstances	5.Q.58	Social rented flats, families and single parents Singles and young families, some receiving benefits Deprived areas and high-rise flats	61 256 1,163	0.5 2.0 8.9	1.5 1.8 2.0	31 112 454	<u> </u>
Not Private Households J.R. Not Private Households		-					
	6.R.61	Active communal population Inactive communal population Business areas without resident population	6 23 0	0.0 0.2 0	0.1 0.3 0	78 62 0	_==
		Total households	12,997				





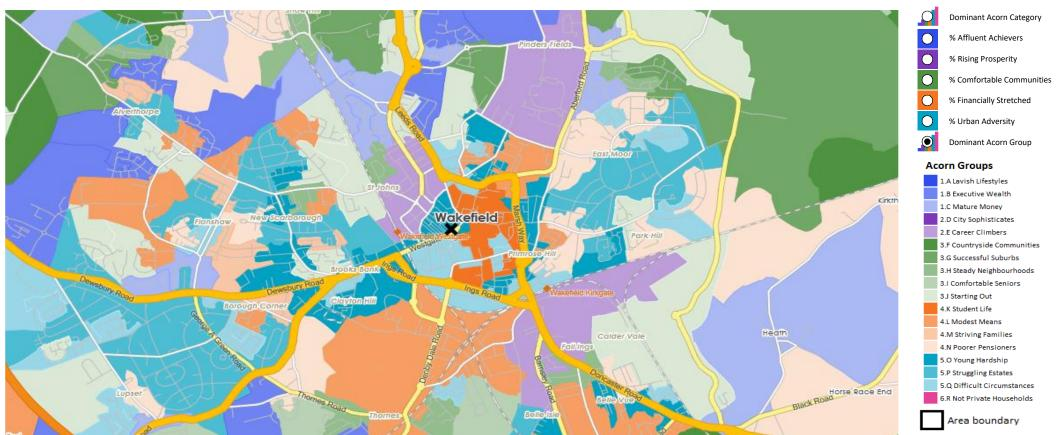
Source: OS Open Data 2018

CATEGORY GROUP TYPE MAP WHAT IS ACORN?

DOMINANT ACORN GROUP - HOUSEHOLDS

 $@ \ 2024\ CACI\ Limited\ and\ all\ other\ applicable\ third\ party\ notices\ (Acorn)\ can\ be\ found\ at\ www.caci.co.uk/copyright notices.pdf$

Area: P04455_Black Swan, Wakefield, WF1 1UY (1 Mile contour)



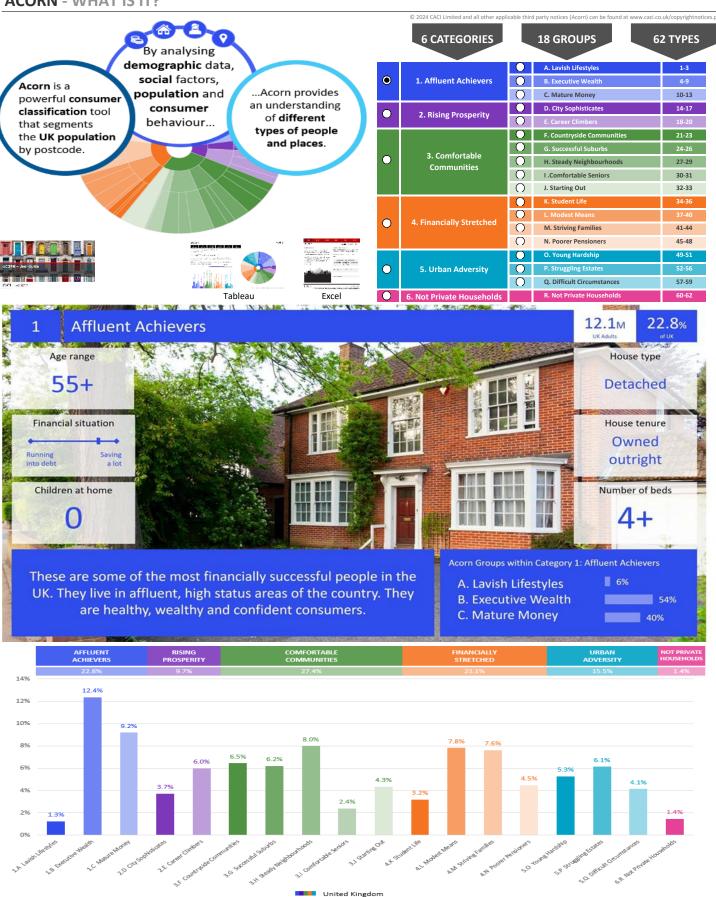






CATEGORY GROUP TYPE MAP WHAT IS ACORN?

ACORN - WHAT IS IT?





MAP OF AREA

© 2024 CACI Limited and all other applicable third party notices can be found at www.caci.co.uk/copyrightnotices.pdf

Source: OS Open Data 2018

Area: P04455_Black Swan, Wakefield, WF1 1UY (1 Mile contour) Wakefield