

CGA LICENCED PREMISES

© 2024 CACI Limited and all other applicable third party notices (CGA) can be found at www.caci.co.uk/copyrightnotices.pdf

Area: P03855_Travellers Rest Inn, Tickhill, DN11 9I
Base: Great Britain
Year: 2023

Licence Type	Profile	Per 1000 Pop (Area)	Per 1000 Pop (Base)	Index	0	100	200
Pubs & Full On	4	80.7	81.7	99		1	
Proprietary Club	0	0.0	7.3	0			
Registered Club	1	20.2	28.2	72			
Restaurant	4	80.7	32.1	251			
Residential	0	0.0	2.7	0			

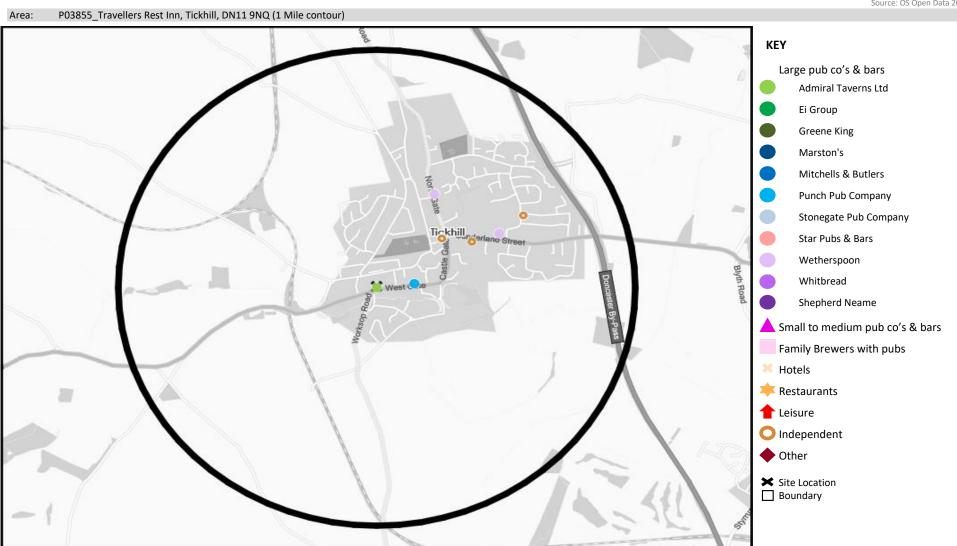
Name	Description	License Type	Owner Name	Postcode
Tickhill Cricket Club	Independent Free	Registered Club	Independent Free	DN11 9EU
Royal Oak	Stonegate Pub Company	Pubs & Full On	Stonegate Pub Company	DN11 9HZ
Taj Cottage Restaurant	Independent Free	Restaurant	Independent Free	DN11 9HZ
Carpenters Arms	Punch Pub Company	Pubs & Full On	Punch Pub Company	DN11 9NE
Travellers Rest	Admiral Taverns Ltd	Pubs & Full On	Admiral Taverns Ltd	DN11 9NQ
Scarborough Arms	Stonegate Pub Company	Pubs & Full On	Stonegate Pub Company	DN11 9QJ
Zaras	Independent Free	Restaurant	Independent Free	DN11 9PT
Jamps	Independent Free	Restaurant	Independent Free	DN11 9LX
Rocco	Independent Free	Restaurant	Independent Free	DN11 9LX



MAP OF AREA

© 2024 CACI Limited and all other applicable third party notices (CGA) can be found at www.caci.co.uk/copyrightnotices.pdf

Source: OS Open Data 2018







CATEGORY GROUP TYPE MAP WHAT IS ACORN?

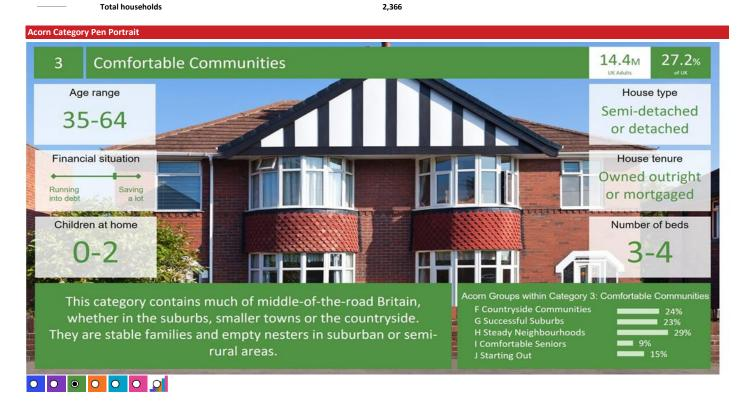
ACORN CATEGORY PROFILE - HOUSEHOLDS

© 2024 CACI Limited and all other applicable third party notices (Acorn) can be found at www.caci.co.uk/copyrightnotices.pdf

Area: P03855_Travellers Rest Inn, Tickhill, DN11 9NQ (1 Mile contour)
Base: Great Britain

Base: Great Year: 2023

Acorn Cat	egory De	escription	Area Profile	% for Area	% for Base	Index 0	100	200
0	1	Affluent Achievers	1,391	58.8	22.1	266		
0	2	Rising Prosperity	33	1.4	10.2	14		
(3	Comfortable Communities	675	28.5	26.5	108		
\bigcirc	4	Financially Stretched	267	11.3	23.7	48		
\bigcirc	5	Urban Adversity	0	0.0	17.2	0		
0	6	Not Private Households	0	0.0	0.3	0		
O	Graph	,						









CATEGORY GROUP TYPE MAP WHAT IS ACORN?

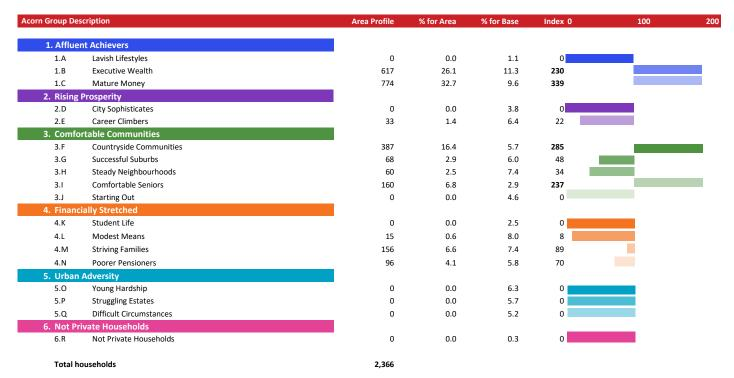
ACORN GROUP PROFILE - HOUSEHOLDS

© 2024 CACI Limited and all other applicable third party notices (Acorn) can be found at www.caci.co.uk/copyrightnotices.pdf

Area: P03855_Travellers Rest Inn, Tickhill, DN11 9NQ (1 Mile contour)

Base: Great Britain

Year: 2023



Acorn Group Pen Portrait








CATEGORY GROUP TYPE MAP WHAT IS ACORN?

ACORN TYPE PROFILE - HOUSEHOLDS

P03855_Travellers Rest Inn, Tickhill, DN11 9NQ (1 Mile contour)

Base: Great Britain







Year: 2023						Pofile %
Acorn Type Description		Area Profile	% for Area % fo	or Base	Index	0 100 200
1. Affluent Achievers 1.A Lavish Lifestyles						
1.A Lavisii Liiestyles	1.A.1 Exclusive enclaves 1.A.2 Metropolitan money	0	0.0 0.0	0.1 0.1	0	
1.B Executive Wealth	1.A.3 Large house luxury	0	0.0	0.9	Ö	
	1.B.4 Asset rich families 1.B.5 Wealthy countryside commuters	345 70	14.6 3.0	2.6 2.5	552 120	
	1.B.6 Financially comfortable families1.B.7 Affluent professionals	150 0	6.3 0.0	2.2 0.9	285 0	
	1.B.9 Prosperous suburban families 1.B.9 Well-off edge of towners	0 52	0.0 2.2	1.5 1.6	0 137	
1.C Mature Money	1.C.10 Better-off villagers 1.C.11 Settled suburbia, older people	275 0	11.6 0.0	3.1 2.8	378 0	
	1.C.12 Retired and empty nesters 1.C.13 Upmarket downsizers	425 74	18.0 3.1	2.5 1.3	729 242	
2. Rising Prosperity 2.D City Sophisticates						
	2.D.14 Townhouse cosmopolitans 2.D.15 Younger professionals in smaller flats	0 0	0.0 0.0	0.7 1.5	0 0	
	2.D.16 Metropolitan professionals 2.D.17 Socialising young renters	0 0	0.0 0.0	0.7 1.0	0 0	
2.E Career Climbers	2.E.18 Career driven young families 2.E.19 First time buyers in small, modern homes	2 31	0.1 1.3	2.0 3.4	4 39	
3. Comfortable Communities	2.E.20 Mixed metropolitan areas	0	0.0	1.0	0	
3.F Countryside Communities	3.F.21 Farms and cottages	3	0.1	1.5	8	
	3.F.22 Older couples and families in rural areas3.F.23 Owner occupiers in small towns and villag	33 ges 351	1.4 14.8	1.0 3.2	139 462	
3.G Successful Suburbs	3.G.24 Comfortably-off families in modern housi		0.0	2.7	0	
3.H Steady Neighbourhoods	3.G.25 Larger family homes, multi-ethnic areas 3.G.26 Semi-professional families, owner occupi	od neighbourhoods 68	0.0 2.9	0.8 2.4	0 119	
3.n Steady Neighbourhoods	3.H.27 Suburban semis, conventional attitudes 3.H.28 Owner occupied terraces, average incom	28 e 0	1.2 0.0	3.5 1.6	34 0	
3.I Comfortable Seniors	3.H.29 Established suburbs, older families	32	1.4	2.3	58	
	3.I.30 Older people, neat and tidy neighbourhoods.I.31 Elderly singles in purpose-built accommod		6.8 0.0	2.4 0.5	285 0	
3.J Starting Out	3.J.32 Educated families in terraces, young child 3.J.33 Smaller houses and starter homes	ren 0 0	0.0 0.0	2.2 2.4	0	
4. Financially Stretched 4.K Student Life	3.3.33 Sitialier flouses and starter florines	U	0.0	2.4	U	
in otation in	4.K.34 Student flats and halls of residence 4.K.35 Term-time terraces	0 0	0.0 0.0	0.3 0.2	0	
4.L Modest Means	4.K.36 Educated young people in flats and tenen	nents 0	0.0	1.9	0	
	4.L.37 Low cost flats in suburban areas4.L.38 Semi-skilled workers in traditional neighb		0.0 0.6	1.4 2.6	0 24	
4 84 Statistics Families	4.L.39 Fading owner occupied terraces 4.L.40 High occupancy terraces, culturally divers	e family areas 0	0.0 0.0	2.9 1.0	0	
4.M Striving Families	4.M.41 Labouring semi-rural estates 4.M.42 Struggling young families in post-war terr	146 aces 0	6.2 0.0	1.6 1.6	387 0	
	4.M.43 Families in right-to-buy estates 4.M.44 Post-war estates, limited means	0 10	0.0 0.4	2.0	0 19	
4.N Poorer Pensioners	4.N.45 Pensioners in social housing, semis and te		1.6	0.8	204	
	4.N.46 Elderly people in social rented flats 4.N.47 Low income older people in smaller semi:		0.0 2.5	1.0 2.2	0 110	
5. Urban Adversity 5.O Young Hardship	4.N.48 Pensioners and singles in social rented fla	ts 0	0.0	1.7	0	
5.0 Toung natusing	5.O.49 Young families in low cost private flats 5.O.50 Struggling younger people in mixed tenur	0 e 0	0.0 0.0	2.2 1.8	0	
5.P Struggling Estates	5.0.51 Young people in small, low cost terraces	0	0.0	2.3	Ö	
	5.P.52 Poorer families, many children, terraced l 5.P.53 Low income terraces	0	0.0 0.0	1.6 0.8	0 0	
	5.P.55 Multi-ethnic, purpose-built estates 5.P.55 Deprived and ethnically diverse in flats	0 0	0.0 0.0	1.0 0.7	0	
5.Q Difficult Circumstances	5.P.56 Low income large families in social rented5.Q.57 Social rented flats, families and single par		0.0	1.6 1.5	0	
	5.Q.58 Singles and young families, some receivin 5.Q.59 Deprived areas and high-rise flats		0.0 0.0 0.0	1.8 2.0	0	
6.R Not Private Households						
	6.R.60 Active communal population 6.R.61 Inactive communal population	0	0.0 0.0	0.1 0.3	0	
	6.R.62 Business areas without resident population Total households		0	0	0	
	i otai nousenoids	2,366				





CATEGORY GROUP TYPE MAP WHAT IS ACORN?

DOMINANT ACORN GROUP - HOUSEHOLDS

© 2024 CACI Limited and all other applicable third party notices (Acorn) can be found at www.caci.co.uk/copyrightnotices.pdf

Source: OS Open Data 2018



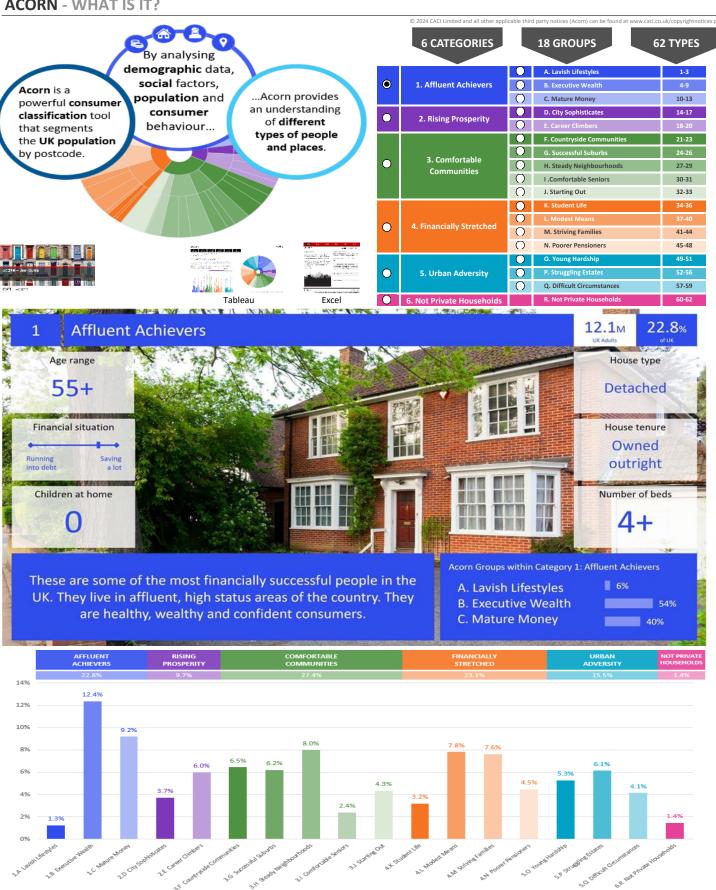






CATEGORY **GROUP** TYPE MAP WHAT IS ACORN?

ACORN - WHAT IS IT?



United Kingdom



MAP OF AREA

© 2024 CACI Limited and all other applicable third party notices can be found at www.caci.co.uk/copyrightnotices.pdf

Source: OS Open Data 2018

Area: P03855_Travellers Rest Inn, Tickhill, DN11 9NQ (1 Mile contour) Tickhill,